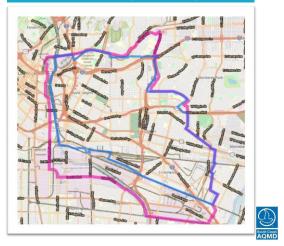
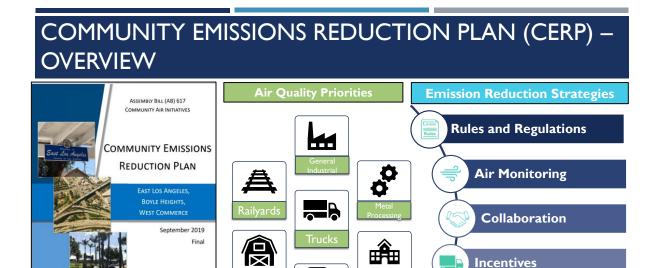


ASSEMBLY BILL 617 OVERVIEW

- Statewide program focused on emissions and exposure reductions in environmental justice communities
- Requires a Community Emissions Reduction Plan (CERP) and Community Air Monitoring Plan (CAMP)

Community Boundary





Incentives


Community Outreach

3

SOUTH COAST

AIR QUALITY MANAGEMENT DISTRICT

COMMUNITY AIR MONITORING PLAN (CAMP) -**OVERVIEW**





ONLINE INFORMATION

ELABHWC Homepage:

http://www.aqmd.gov/nav/about/initiatives/environmental-justice/ab617-134/east-la

ELABHWC CERP:

http://www.aqmd.gov/docs/default-source/ab-617-ab-134/steering-committees/eastla/cerp/carb-submittal/final-cerp.pdf?sfvrsn=8

ELABHWC CAMP:

http://www.aqmd.gov/docs/default-source/ab-617-ab-134/camps/elabhwccamp.pdf?sfvrsn=4



5

AIR QUALITY PRIORITIES COVERED TODAY



Neighborhood and Freeway Truck and Automobile Traffic

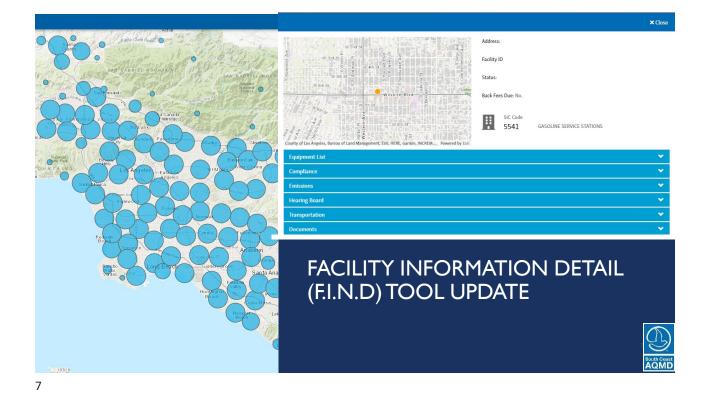


Schools, Childcare Centers, Community Centers, Libraries and Public Housing Projects



General Industrial Facilities, etc.






CERP IMPLEMENTATION – FACILITY INFORMATION DETAIL (F.I.N.D) TOOL

- Chapter 5h General Industrial, Action I
 - CSC asked for emissions and compliance information for facilities in the community
 - Demonstrate FIND tool to provide training and awareness
 - Seek community feedback on FIND





WHAT IS F.I.N.D.?

- Facility Information Detail
- Mobile-friendly web application
- Search for facilities located within the South Coast AQMD



SEARCH FOR FACILITIES

- Name & Address
- Facility ID
- Application Number
- NOV or NC
- Hearing Board Case
- Map

11



INFORMATION PROVIDED

- Facility Details
- Equipment List
- Notices of Violation/Notices to Comply
- AER Emissions
- Hearing Board
- Transportation
- Documents

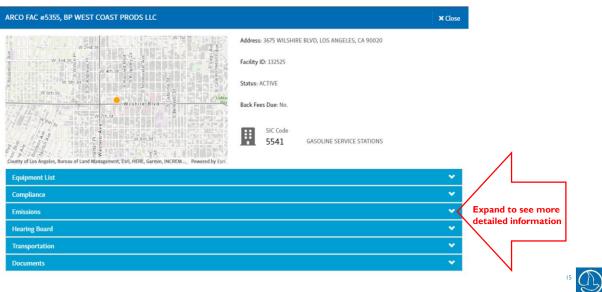


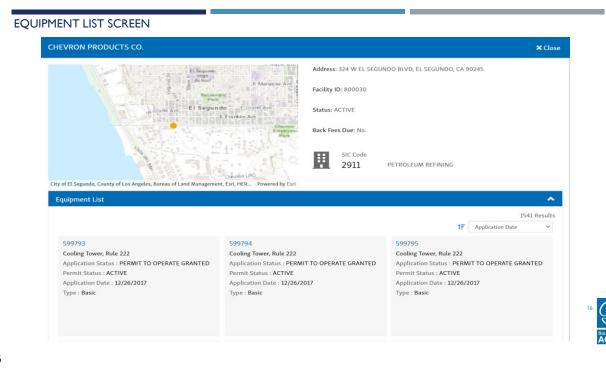
SEARCH SCREEN						
South Coast AQMD	Ξ Facility INfor	mation Detail (F.I.N.D.)				
Select Search Type	Name	Facility INfo	rmation Detai مه	l (F.I.N.D.)		
Find a Facility	Ŧ				RECLAIM TITLE V	Q SEARCH
						13

SEARCH RESULTS

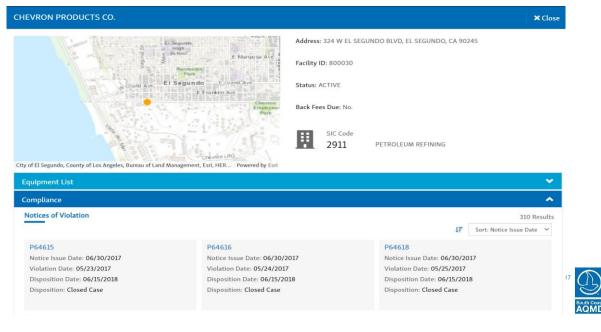
Select Search Type Source Find a Facility	ARCO	Street	City Zip LOS ANGELES	📑 RECLAIM 📄 TITLE V 🔍 🔍 SEARCH
Facility ID Application Number NOV or NC Hearing Board Case		tion on the map	Hereard Hiter	266 Res earch Filters 17 Sert State 26172 Facility Name ARCO DLR, RICARDO MENDOZA
	An and a second se	Anno Frence Cy Anno Frence Cy Francist	Facility Address: 922 S FIGUEROA 57, LOS ANGELES, CA 900 Status: ACTIVE 174635 Facility Name ARCO #2114 Facility Address: 406 ADAMS BLVD, LOS ANGELES, CA 90014 Status: ACTIVE	Status: ACTIVE 132555 Facility Name ARCO FAC #5155, BP WEST COAST PROOS LLC
Anne and Ann	Normania Tala Del Del Tech Late		Statist Facility Name ARCO #00191: NADA BOUTROS & GARY BOUT Facility Address: 24012 EWHITTER BLVD, LOS ANGELES, CA 9 Status: ACTVE	
Heatherne N	and the second s	Sever Annual Several S	123618 Facility Name ARCO AM/PM #81294, 21ST CENTURY PROP LL Facility Address: 3073 LOS FELIZ BLVD, LOS ANGELES, CA 900 Stutus: ACTIVE	

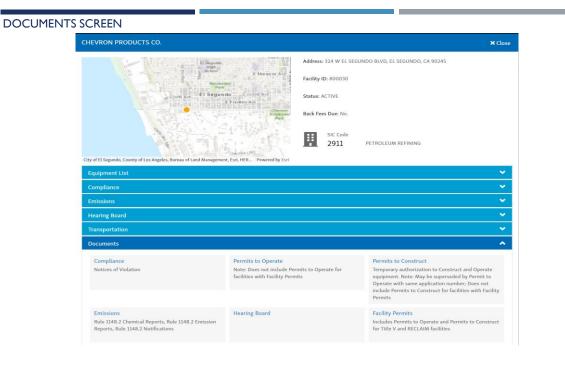
FACILITY DETAILS SCREEN





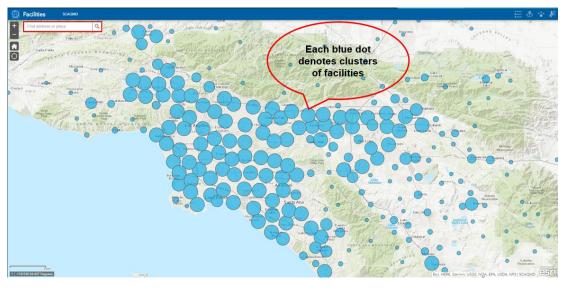
COMPLIANCE SCREEN







FACILITY SEARCH USING F.I.N.D. MAP







USER FEEDBACK & REQUESTED FEATURES

- Expand map features more searching & filtering
- Search facility attributes:
 - Compliance Data
 - Facility Type
 - AB617 Community
 - Permit Data
- Data Export

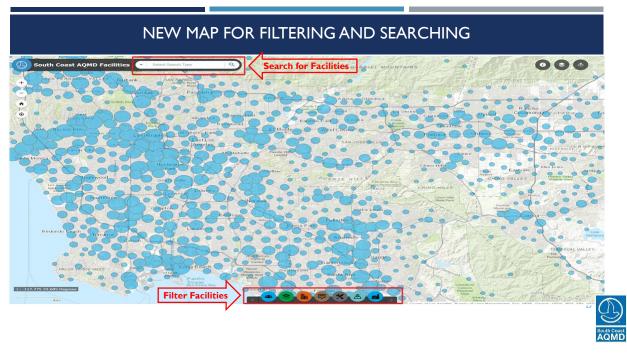
21

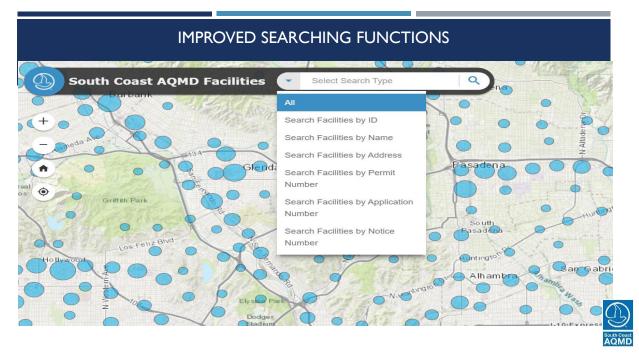


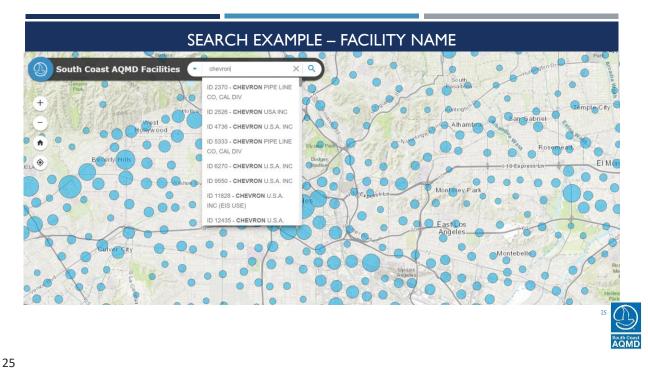
NEW VERSION – 2ND QUARTER 2021

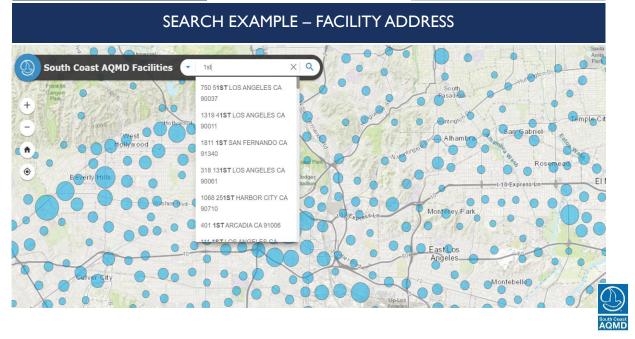
- FIND web application:
 - Search NOV/NC by address
- New Map:
 - Enhanced Searching by Name/Address, Permit, Compliance
 - Filter Facilities by Industry Type, Compliance, Active Permits
- AB617 Community display and filter

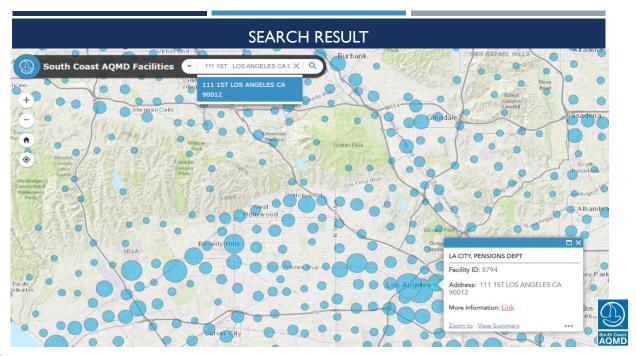


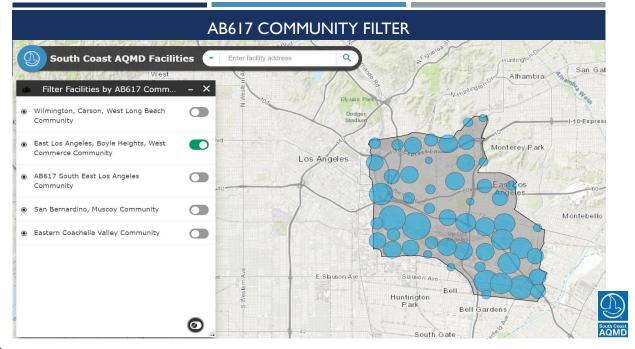


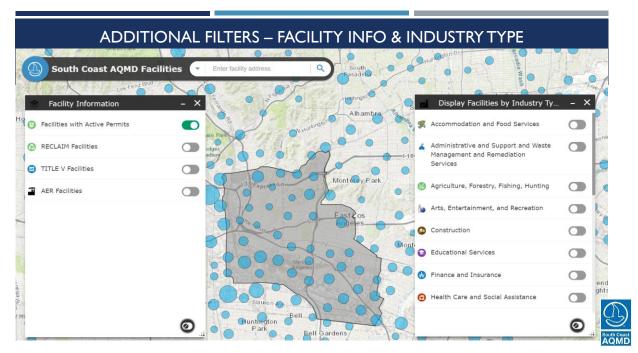


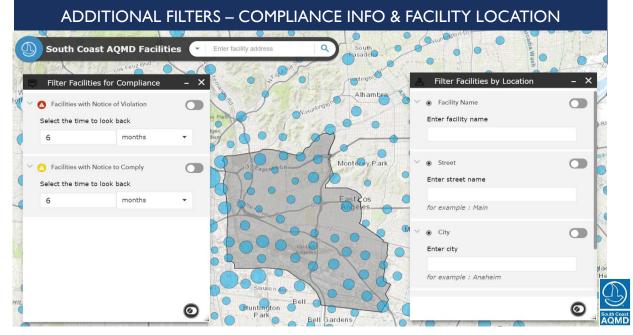


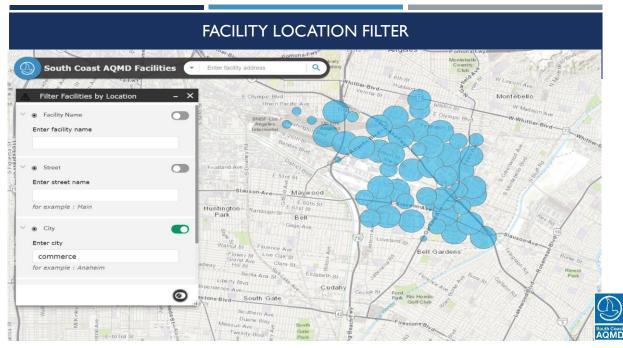












F.I.N.D.

- www.aqmd.gov/find
- www.aqmd.gov/findmap

Questions/Comments:

Brian Roche

Broche@aqmd.gov





INCENTIVES BUDGETING DISCUSSION RECAP



INCENTIVES BUDGETING DISCUSSION RECAP

- Chapter 5b Trucks, Action 2
 - □ CSC asked for funding to incentivize cleaner trucks in the community
 - Action 2 commits South Coast AQMD staff to identifying incentive funding to accelerate adoption of cleaner trucks
- Chapter 5g Exposure Reduction, Actions 2 and 3
 - CSC asked for air filtration systems at schools and homes
 - Action 3 commits South Coast AQMD staff to identifying funding for home filtration systems



PROJECT DISTRIBUTION POLL RESULTS

- 21 CSC members responded
- CAPP Year 3 Grant disbursement request submitted to CARB on April 29, 2021
- \$5.57M for ELABHWC
- CARB staff to review and approve



33% Zero-Emission Trucks ~ \$1.8M



33% Home Air Filtration Systems ~ \$1.8M



33% School Air Filtration Systems and Replacement Filters ~ \$1.8M





INCENTIVES BUDGETING DISCUSSION RECAP AND NEXT STEPS vicki white technology implementation manager



INCENTIVE FUNDING – NEXT STEPS

- Based on CARB Community Air Protection Incentives 2019 Guidelines
- Project Plans allow us to customize to address specific community needs and priorities





37

PROJECT PLAN – REQUIRED ELEMENTS

- Project-Identification
- Community Support
- Participant Requirements
- Funding Amounts
- Project Selection
- Reporting
- Inspection Requirements





INCENTIVE FUNDING – PUBLIC PROCESS

- South Coast AQMD needs your input to develop criteria for funding truck priorities
- Truck project plan will include multiple CSCs
- Fall 2021 thru early 2022, hold 2 to 3 workshops to seek CSC input on criteria and project plan development for trucks



USEFUL LINKS

- Community Air Protection Incentives 2019 Guidelines: <u>ww2.arb.ca.gov/our-work/programs/community-air-protection-incentives</u>
- Link to CARB-approved Project Plans: <u>ww2.arb.ca.gov/our-work/programs/community-air-protection-incentives/stationary-source-and-community-identified</u>
- South Coast AQMD website for Community Air Protection Incentives: <u>www.aqmd.gov/cappincentives</u>



CARB & SOUTH COAST AQMD COMPLIANCE UPDATE

- Chapter 5b Trucks, Action I
 - CSC expressed concerns with emissions from idling trucks
 - Focused enforcement is a CERP strategy to reduce emissions from idling trucks



AQ Priorities: Trucks



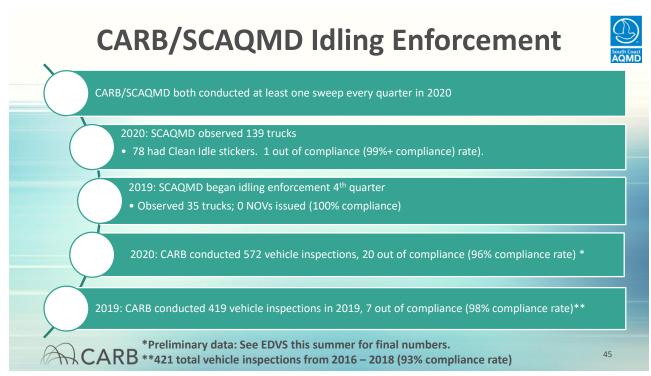
CARB's CERP Enforcement Commitments for ELABHWC


Action	Frequency
(5B: Action 2) Drayage Truck and Truck and Bus Regulations Enforcement	Conduct focused enforcement of our Truck and Bus and Drayage Truck rules
(5B: Action 1) Idling Enforcement Sweeps	Conduct focused enforcement for idling trucks at a minimum quarterly
(5B: Action 1) Collaborate with the CSC to inform community members on how to report idling trucks	Engage in two outreach events and provide outreach materials to community members how to report idling trucks
Report back to CSC	Report back to CSC bi-annually (twice a year) and adjust enforcement efforts
CARB	43

Where is idling allowed and not allowed?

A CARB 44

44



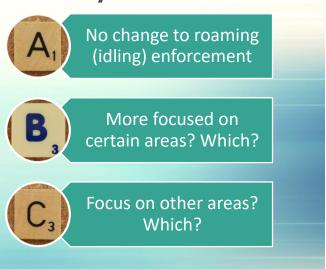


Next Steps: Any changes to truck enforcement of the idling rules this next year?

From the CERP (Chapter 5B, pages 5b-4 and 5b-5):

"Conduct focused enforcement for idling trucks in high traffic areas, prioritizing areas near schools and residential areas. Other areas prioritized by the CSC include areas near distribution centers and high traffic corridors such as Soto Street, 4th Street, and Whittier Blvd."







Date	Location	City	# trucks or buses observed	# of idling Clean Idle stickers observed	# NOVs issued
2/25	4th St/Clarence, 4th St/Mott, Bonnie Beach/Worth St	East LA	17	10	1
5/19	Union Pacific/Eastman, Sunol Dr/Dunham St, Noakes St/Eastman, Washington Blvd/Ayers Ave, Fidelia Ave/Sheila St	Commerce	62	36	0
8/5	Atlantic/Riggin, Whittier/Ferris, Whittier/Oakford, Gerhart/Olympic, Ferguson/Gaspar, Ferguson/Saybrook	Los Angeles	39	16	0
11/3	Randolph St/S Malt Ave, E Gage Ave/Emil Ave, NE Corner of S Eastern Ave/Harbor St, Supply Ave/ Condor St	Commerce	21	16	0
A	CARB				48

ELABHWC CARB 2020 Idling Enforcement Locations

Date	Address	Passed	Inspections	8/17	E Olympic Blvd.	16	17
1/13	2652 E. 12 th St., LA	19	19	8/20	2529 S Santa Fe Ave	13	14
1/27	1525 Los Palos St. LA	30	31	8/24	746 S Alameda St	10	10
2/12	3737 S Soto St	10	11	8/25	E Washington Blvd	7	8
2/24	E 6th St & S Anderson St	4	4	8/26	Valley Blvd & N Mission Rd	12	12
2/24	E 26th St & S Soto St	12	12	8/27	E Washington Blvd	11	11
2/24	Whittier Blvd	4	4	8/31	2652 E 12th St	8	9
3/12	Calada St & E Olympic Blvd	13	14	9/1	5261 E Washington Blvd	22	22
3/16	2650 E Olympic Blvd	11	11	9/2	Valley Blvd & N Mission Rd	15	16
6/10	935 S Boyle Ave	15	17	9/3	1751 S Soto St	20	21
7/15	2484 E Olympic Blvd	17	18	9/9	Valley Blvd & N Mission Rd	8	8
	(off-road, not commercial)			9/9	E Washington Blvd & S Soto St	15	15
7/21	Roaming LA	7	9	9/10	E Washington Blvd & Garfield Ave, Commerce	15	16
7/22	1400 Calzona St.	23	24	9/17	E Washington Blvd & Garfield Ave	13	14
7/23	3737 S Soto St	15	15	9/21	Atlantic Blvd	20	21
7/27	Rio Vista Ave & S Soto St	8	9	9/23	Valley Blvd & N Mission Rd	12	12
7/28	2445 Ralph Lieberman Ave	31	31	9/24	E Washington Blvd & Eastern Ave, Commerce	13	13
7/30	1601 S Soto St	13	13	9/30	5729 Smithway St	23	23
8/3	1585 Rio Vista Ave	9	9	10/8	2720 E 11th St, Los Angeles, CA 90023	17	18
8/6	3200 E Washington Blvd	15	15	10/14	3200 E Washington Blvd, LA, CA 90058	10	10
8/12	Valley Blvd & N Mission Rd	12	12	11/12	2600 S Eastern Ave, Commerce, CA 90040	4	4

CARB *Preliminary data – EDVS map expected to be updated by the end of June

50





RULE 2305 -WAREHOUSE INDIRECT SOURCE RULE (ISR) UPDATE

WAREHOUSE INDIRECT SOURCE RULE (RULE 2305) UPDATE

- Chapter 5b Trucks, Action 2
 - Emissions from trucks accessing warehouses are a CSC concern
 - Developing the Warehouse Indirect Source Rule (ISR) is a CERP strategy to reduce emissions associated with warehouse activity, including trucks

AQ Priorities: Trucks

51

RULE 2305 UPDATE

Public Hearing with Governing Board

- Rule 2305 and Rule 316 adopted
- Fulfills one of the key actions requested by the CSCs
- 362 Rule 2305 applicable warehouses in ELABHWC

Upcoming Dates

- Warehouse Operations Notification (Sept 1, 2021)
- First Compliance Period for Warehouses ≥ 250,000 sq ft (Jan 1, 2022 – Dec 31, 2022)





NEXT STEPS

- Submit into the SIP
- Outreach to regulated community
- Develop compliance program and online portal
- New email for Rule 2305 questions <u>waire-program@aqmd.gov</u> WAIRE Program hotline 909-396-3140

Questions?

53

CAMP IMPLEMENTATION & MONITORING PROGRESS REPORTS



2ND QUARTER CSC MEETING 2021

PAYAM PAKBIN, PhD PROGRAM SUPERVISOR

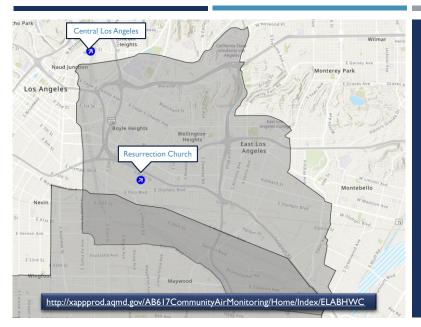




PROGRESS REPORTS FOR EACH AIR QUALITY PRIORITY Progress report on the monitoring actions in the CERP

- Each report contains:
 - Background and objectives of air monitoring
 - Monitoring methods and strategies
 - Air monitoring results
 - Data interpretation
 - Next steps





BASELINE MEASUREMENTS AT ELABHWC COMMUNITY STATIONS

You can now access hourly air toxic metals data at the Resurrection Church site on the data display tool



WHY DO WE DO BASELINE MEASUREMENTS?

- Baseline measurements is one of the CAMP actions
- To provide information about general air quality conditions
- To provide hourly air pollution levels and compare them with air quality standards and health thresholds
- To compare the levels measured in this community to air pollution levels in other communities
- To track the progress of emission reduction strategies, by repeating the same measurements at the same locations after the CERP has been implemented

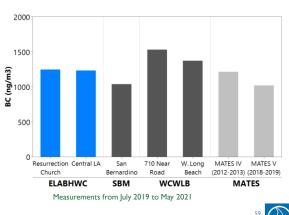


UPDATE ON BASELINE MEASUREMENTS: BLACK CARBON

Based on South Coast AQMD's **Multiple Air Toxics Exposure Study (MATES**) diesel particulate matter (diesel PM) is the air toxic with the highest health impact in the Basin

- Diesel PM cannot be measured
- <u>Soot or black carbon</u> (<u>BC</u>) is a good indicator for diesel PM



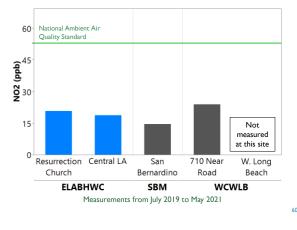


59

UPDATE ON BASELINE MEASUREMENTS: NITROGEN DIOXIDE

<u>Nitrogen dioxide (NO₂)</u> is a highly reactive gas that is mainly emitted from burning of fuel. This includes tailpipe emissions from cars, trucks and buses, and off-road equipment

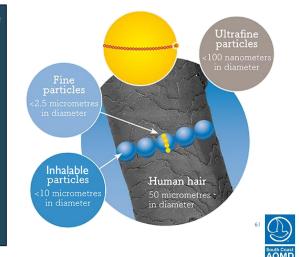
- Exposure to high levels of NO₂ can lead to adverse health impacts
- NO₂ reacts with other chemicals in the air to form both PM and ozone





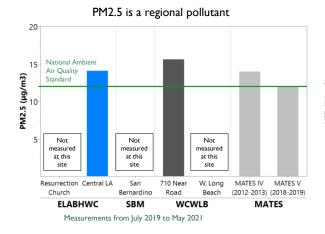
PARTICULATE MATTER

- Particulate matter (PM) can significantly vary in size and chemical composition depending on the source of emissions
 - PMI0 (inhalable PM) are the larger inhalable particles that can be emitted from resuspension of dust
 - PM2.5 (fine PM) can be emitted from fuel combustion, brake and tire wear, and industrial sources. However, most PM2.5 in LA Basin is from regional sources
 - UFP (ultrafine PM) are significantly smaller and are short-lived in the atmosphere. Therefore, they have localized impact and have much higher concentrations near major roadways

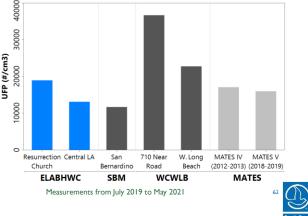


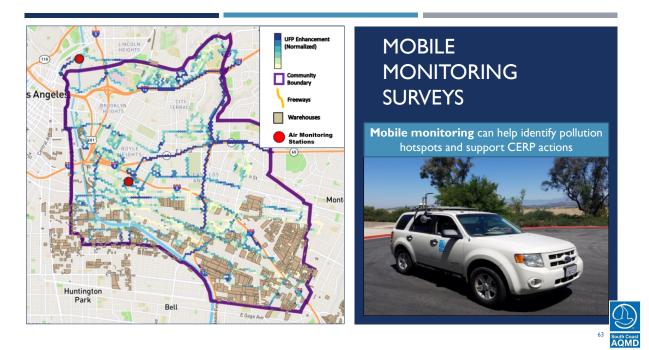
61

UPDATE ON BASELINE MEASUREMENTS: PARTICULATE MATTER



UFP is a localized pollutant



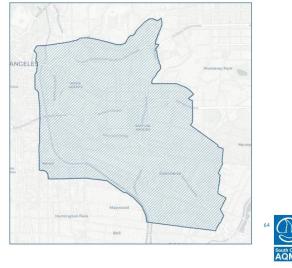


COMPREHENSIVE MOBILE MEASUREMENTS BY ACLIMA

Starting on July 2021, Aclima will deploy an independently operated fleet of instrumented vehicles in ELABHWC to measure the following air pollutants:

- PM2.5, NO₂, NO, O₃, CO₂, CO, BC and total VOCs
 - 24 hours/day and 7 days a week
 - July I September 30, 2021

The cars are operated by drivers hired within the community



SEEKING CSC INPUT

Comments, Questions, Concerns?

Please contact: Payam Pakbin <u>ppakbin@aqmd.gov</u> 909-396-2122



