

Boyle Heights, East Los Angeles, West Commerce Community Steering Committee Meeting #1

> Wednesday, November 28, 2018 Boyle Heights, Los Angeles, CA

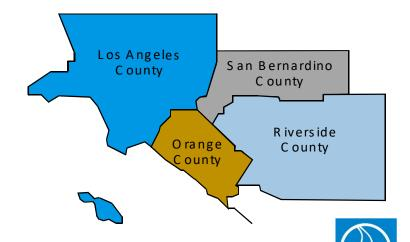


## Who is the SCAQMD?

Regional Government Agency Responsible for Protecting Our Residents from the Health Effects of Air Pollution

What we do

- Develop Air Quality Management Plan
- Adopt air quality rules and regulations
- Issue permits
- Conduct periodic inspections and respond to air quality complaints
- Enforce District rules through inspections and complaints
- Issue violations and assess penalties as appropriate
- Develop and deploy clean technology
- Conduct air monitoring
- Engage with all stakeholders through public outreach



## **Relevant Agencies and Authorities**

#### **National**

U.S. Environmental Protection Agency





California Water
Resources Control
Board

California Occupational Safety and Health Administration



#### **State**

California Air Resources Board



Department of Toxic Substances Control



The Office of Environmental Health Hazard Assessment



### Regional / Local

South Coast Air Quality
Management District



Los Angeles County
Department of Public Health



Southern California

Association of

Governments



County of Los Angeles



Land use authority

City of Commerce

City of Los Angeles





## Air Quality: Regulatory Structure

## U.S. Environmental Protection Agency

#### California Air Resources Board

#### Local Air Districts (SCAQMD)

- Adopts Health-Based National Air Quality Standards
- Regulates
   Interstate Sources
   (Trucks, Trains, etc.)
- Adopts Health-Based State Air Quality Standards
- Regulates Cars,Trucks, Fuels,Consumer Products
- Monitor Air
   Quality; Issue
   Health Alerts
- Prepare Clean Air Plans
- Regulate over 27,000 Stationary Sources
- Issue over 10,000 permits annually











# Key elements of AB 617

Community Air Monitoring Community Emission Reduction Plans Community
Steering
Committee

Easier
Access to
Emissions
Data

Community centered /

Clean Technology Investments Best Emission Controls



## **Community Steering Committee**

## **Purpose**

Identify and prioritize air pollution issues

**Guide strategies for:** 

- Community air monitoring
- Emissions reduction program

Provide input on community definition

Develop approaches and assist with community outreach

**Track progress** 



### Who should/will be part of it?

Active residents and community leaders



Local business owners or workers



**Community organizations** 

**Others** 



Agencies, e.g. Local land use, public health, etc.

# Community Air Initiatives Program Structure and Timeline



**Identify Community Air Quality Concerns** 

- Committee Input
- Technical Data

Oct 2018-Jan 2019



Prioritize Sources of Emissions and Areas with High Exposure Concerns

- Target areas/pollutants for air monitoring
- Target sources/places for emissions or exposure reduction

Jan 2019-Mar 2019



Develop Strategies to Reduce Emissions and Exposures and Metrics for Tracking Progress

- Community Air Monitoring Plan
- Community Emissions Reduction Plan

Mar 2019-Oct 2019



# CSC Role and Meeting Expectations

#### Role of the Committee:

- Advisory Role
- Emphasis on Building Consensus
- Open to the Public

#### **Meeting Expectations:**

- Primary or Alternate member only one participates on the CSC at each meeting
- Raise tent cards if you want to speak
- Stay on topic
- Staff will be available to discuss other questions after meeting

# Air Pollution: Background



## Key types of air pollution



#### **Examples:**

- Carbon Dioxide (CO2)
- Methane (CH4)
- Chlorofluorocarbons (CFCs)
- Hydrofluorocarbons (HFCs)
- Nitrous Oxide (N2O)

#### **Examples:**

- Carbon Monoxide (CO)
- Lead (Pb)
- Nitrogen Dioxide (NO<sub>2</sub>)
- Particulate Matter (PM)
- Ozone (O<sub>3</sub>)
- Sulfur Dioxide (SO<sub>2</sub>)

#### **Examples:**

- Diesel PM
- Arsenic
- Hexavalent Chromium
- Benzene
- Nickel
- Mercury
- •... dozens more



How we tackle air pollution "Air Quality Planning"







Use data:

- Monitoring
  - Inventory
  - Modeling

Develop plans and strategies

Put plans into action and Track progress



## **Monitoring efforts**


### **Regulatory monitoring stations**



#### **Mobile Laboratories**



#### **Low-Cost Sensor Networks**



## What actions can we take?

- Rules & Enforcement
- Enforceable agreements
- Incentive funding for Cleaner Technologies







# What actions can we take (with help from partners)?



## Approaches to alter or mitigate the impacts:

- Alternative trucks routes or timing
- Storage and container staging facilities
- Reducing vehicle miles travelled



## Tools and resources to support education and advocacy with:

- Local government agencies (Public Health)
- Local land use planning



### **Exposure mitigation methods:**

- Air filters
- Buffer zones
- Tree barriers



Air Pollution Sources in the Boyle Heights, East LA, and West Commerce Community




What pollutants are coming from these sources? How much from each source?



Helps us identify what pollution sources need to be addressed through this program



**Emission Source Categories** 



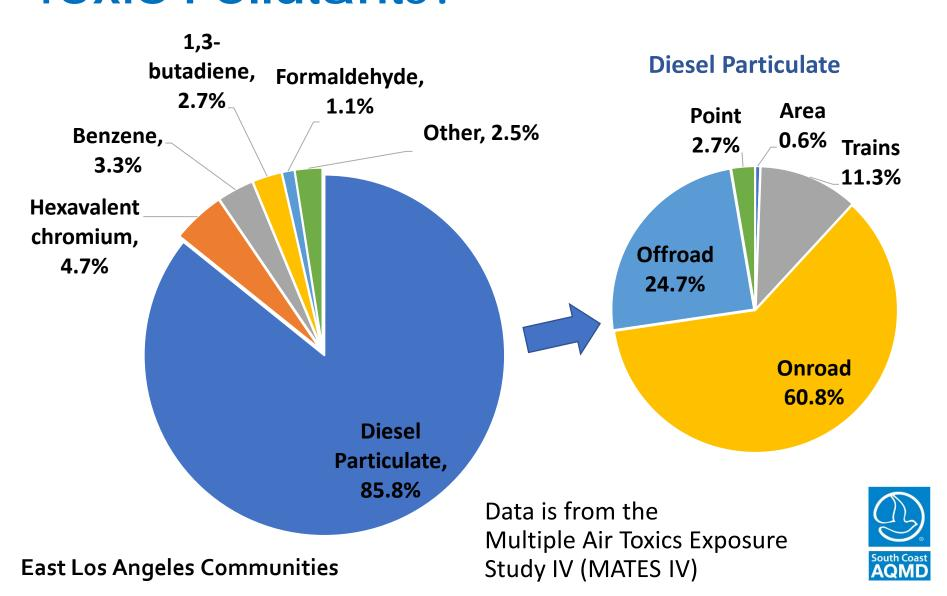








# What are the Sources of Air Toxic Pollutants?



## Summary of the Air Pollution Emission Profiles by Major Source Category

- Air toxics cancer risk is mostly driven by Diesel PM from both on-road and off-road mobile sources and some from trains.
  - VOC and metal emissions from all types of sources are also important (including stationary sources)
- There is a lot of existing data that can be used as the basis for plan development
- We are working on new data, modeling and monitoring, which will inform planning efforts when available



## **Community Mapping**

Boyle Heights, East Los Angeles, West Commerce



## Air Quality Concerns Mapping Activity

#### **Purpose:**

To get input about specific air pollution concerns in this community

- Which facilities
- Which areas
- Which concerns

#### What we will do with this information:

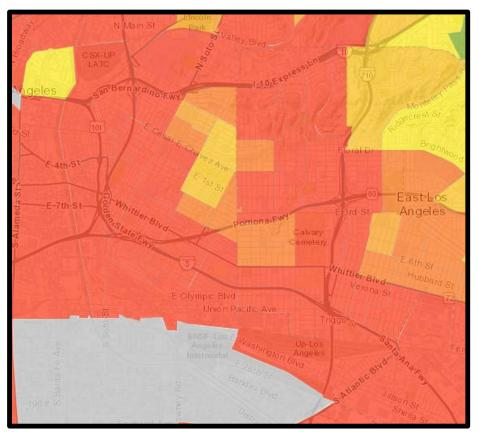
- Organize list of concerns
- Evaluate how they compare with the technical data
- Work with CSC to prioritize concerns that can be addressed through AB 617 Community Air Initiatives in this community





## How we developed the preliminary Community "Boundaries"

- Used CalEnviroScreen
   3.0 and MATES IV data to identify disadvantaged areas with local air pollution
- Help us finalize which areas within the area we identified should be the focus of our work through this program





## Community "Boundaries"

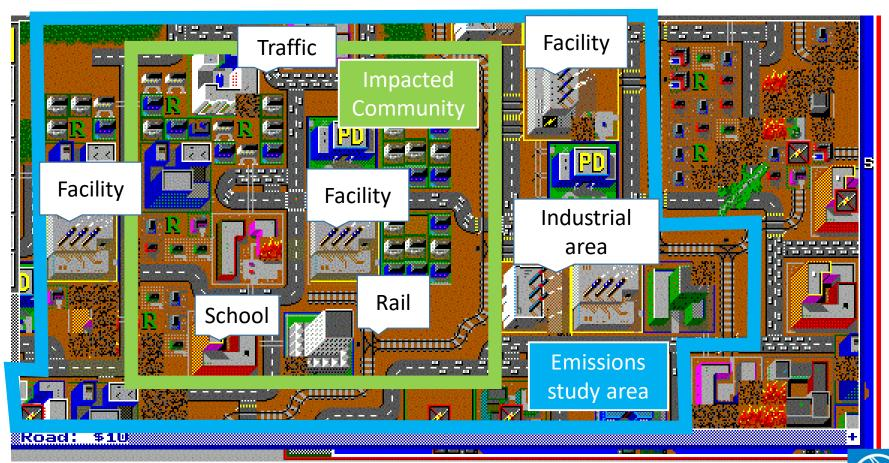
- Purpose: to guide where AB 617 resources in this community will be focused
  - Monitoring
  - Incentives
  - Emissions Reductions
- How to do this:
  - 1. Identify the main "impacted area"
  - 2. Identify "emissions study area" which includes the "impacted area", plus nearby air pollution sources

NOTE: Neighborhoods outside the "impacted area" will still benefit from reducing air pollution emissions near the boundary.

NOTE: Our rules, enforcement and other programs still apply to all facilities in our region



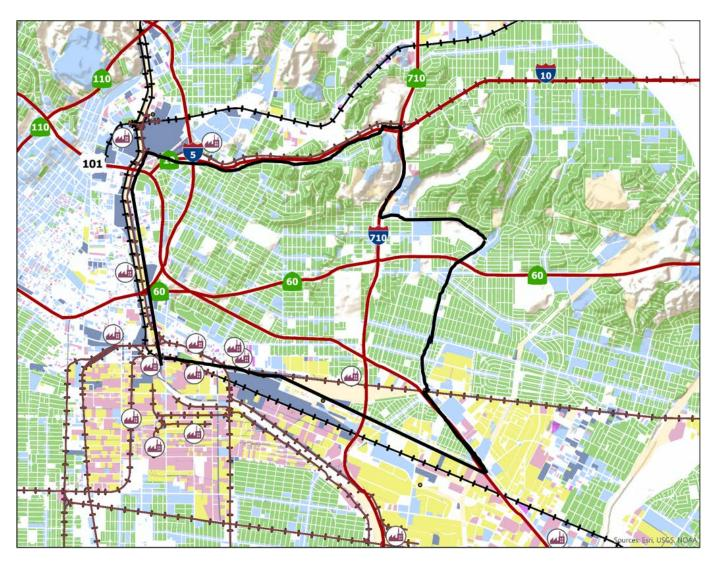
# Community Boundaries - Example





## **Community Boundaries -**

Designating the "Impacted Community"







### **SCAQMD's Main Incentive Programs**

#### **Carl Moyer Program**

- Trucks
- Transit buses
- Refuse trucks
- Public agency/utility vehicles
- Emergency vehicles
- Construction/Ag
- Marine Vessels
- Shore Power
- Locomotives
- Cargo Handling
- Infrastructure

www.AQMD.gov/Moyer



- 1998 Present
- \$467 Million
- 6,708 vehicles
- **Emissions Reduced (tpy):**

NOx: 7,598 PM: 222



- Trucks & TRU
- Locomotives
- Shore Power
- Cargo Handling















- \$485 Million
- >7,300 vehicles
- **Emissions Reduced (tpy):** NOx: 7,086 PM: 220








## SCAQMD's Main Incentive Programs

#### **Replace Your Ride**

- Light-Duty Vehicles
- Alternative Mobility Options (transit passes, Uber, Lyft)
- Electric vehicle chargers

www.ReplaceYourRide.com





- 2015 Present
- \$24 Million
- 3,100 vehicles
- Emissions Reduced (tpy):
   NOx: 29 HC: 67 CO: 8,031

### Lower Emission School Bus Program

- School buses
- Infrastructure
- CNG tank replacements





- 2001 Present
- \$280 Million
- 5,000 vehicles
- Emissions Reduced (tpy):
   NOx: 219 PM: 25



## Incentive Projects for Community Air Protection Carl Moyer and Prop1B (AB134)

- >\$101 million project funds from AB 134
- >89% are located in disadvantaged and low-income communities



#### Projects include:

- Off-road equipment cleanest equipment available
- Near-zero emission heavy-duty trucks



- ➤ ELA/Boyle Heights (\$319,622)
- Downtown Diversion Waste Management
- ➤ Nestle Waters NA, Inc.



## Additional Incentives for Community Air Protection (SB856) (2018)

#### \$245 million (statewide)

- Mobile Sources

- Charging Infrastructure
   Stationary Sources
   Projects for Community Emission Reduction Programs

**Early or Extra** emissions reductions beyond rules and regulations

Disadvantaged and low-income communities



## New Opportunities from Second Year Incentive Funds

- >\$245 million statewide in Community Air Protection Funds for:
  - ➤ Mobile source projects, again through Moyer and Proposition 1B
  - ➤ Zero-emission charging infrastructure, especially for medium and heavyduty vehicles
  - >Stationary source projects to reduce air toxics and criteria pollutants
  - Projects and programs in Community Emission Reduction Programs



- Project decisions consistent with community priorities
- ➤ Must deliver early or extra emission reductions beyond rules and regs
- Statute adds priority to zero-emission equipment

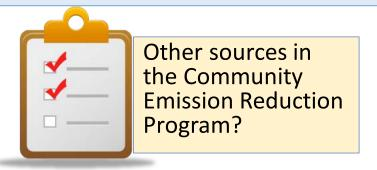


## **Developing New Incentive Projects**

- ➤ Guidelines needed for added incentive strategies
- What are the pollutants that pose higher risk, and where do they come from?



- Risk-weighted emissions inventory for this area suggests:
  - ➤ Diesel particulate from trucks, heavy equipment, pumps and generators
  - ➤ Particulate matter (PM10 and PM2.5) from a wide variety of stationary sources including turbines, spray booths and boilers
  - Hexavalent chromium emissions from surface coating operations
  - Lesser impacts from Benzene, 1,3-Butadiene, and polycyclic aromatic hydrocarbons







## **Next Steps on New CAP Incentives**

- CARB seeks your comments and ideas on the key sources to address with incentive funds!
  - **≻**Tonight
  - Other meetings or phone calls
  - Emails to <u>carlhelp@arb.ca.gov</u>
- ➤ Develop new guidelines in first half of 2019
  - Add key stationary sources with incentives potential
  - Consider new mobile sources (e.g., lawn and garden)
  - ➤ Other programs/projects identified in CERPs
- Continue progress on mobile sources and zero-emission infrastructure as new guidelines are developed





## **CSC** charter

## What is it?

A document that **outlines the conditions** under which the community steering committee is organized, and defines its goals, membership process, roles and responsibilities



## Why is it needed?

It formally authorizes the existence of the committee and provides a reference source for the future. The charter gives a direction and a purpose from start to end.

## How is it approved?

All community members must approve CSC charter **by signing the CSC participation agreement**. By doing this, each CSC member agrees to the principles, goals and expected conduct during the development of the Community Air Plan

## **Comments deadline:**

December 21st, 2018



## Some questions for the CSC

- Any feedback on the charter?
- 2. Would it be helpful if we had a short bio from everyone that we can post on our website?
- 3. Meeting Co-hosts anyone interested?
  - One person from Boyle Heights
  - One person from East Los Angeles
  - One person from West Commerce
- 4. Outreach help to CSC members without email access
- 5. We are thinking of putting together a single Community Initiative Technical Advisory Group
  - Discuss data and methods for modeling, monitoring, inventory
  - 2-3 members from each of our three Year 1 communities plus technical experts
  - Quarterly meetings at SCAQMD Diamond Bar Headquarters
  - Would anyone here like to be part of it? Any nominations?
- 6. Any agenda requests?



## **Next Steps**

- Complete the Survey
  - We will share results, which will help us plan future meetings
- Materials to review before the next meeting:
  - Final charter, for you to sign and return
  - Summary of air pollution concerns identified today
- Next meeting: January 2019 (date TBD)
- Likely Topics:
  - Community boundaries
  - Air pollution monitoring
  - Prioritization of community air pollution concerns
  - Rulemaking update on Best Available Retrofit Control Technology



